
he Willamette Wildlife Mitigation Program






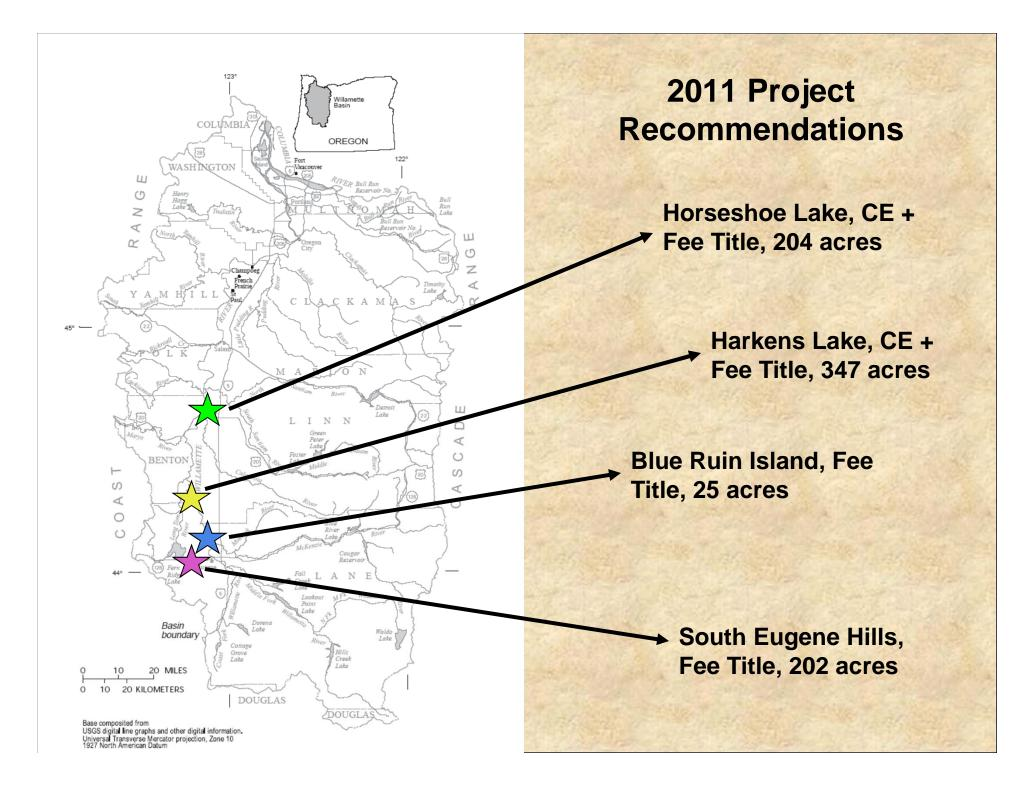
Background

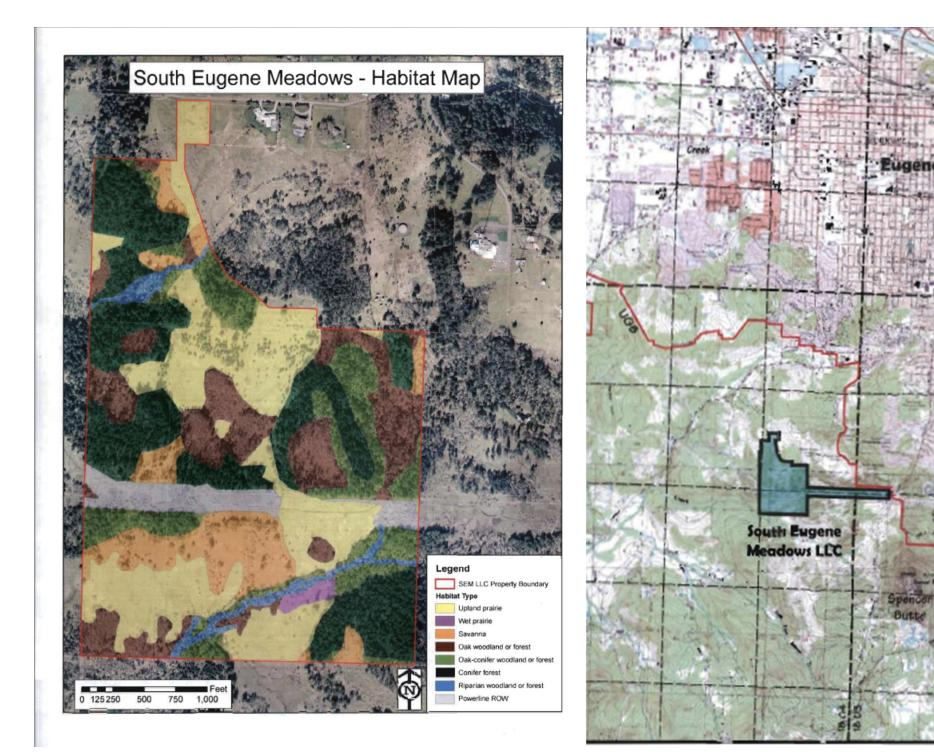
- Agreement signed October 2010
- \$117 million for wildlife habitat conservation and restoration in the Willamette Basin over 15 years
- Involves the Confederated Tribes of Warm Springs, Grande Ronde, and Siletz
- Initiated a collaborative process for developing and applying the project selection criteria
- Strongly affirmed the value of cost sharing from other entities as an element to include in the project selection criteria
- Defines "dual credit" project provisions related to fish habitat benefits through the Willamette Biological Opinion
- Consistent with NWPPC sub basin plan and Oregon Conservation Strategy objectives

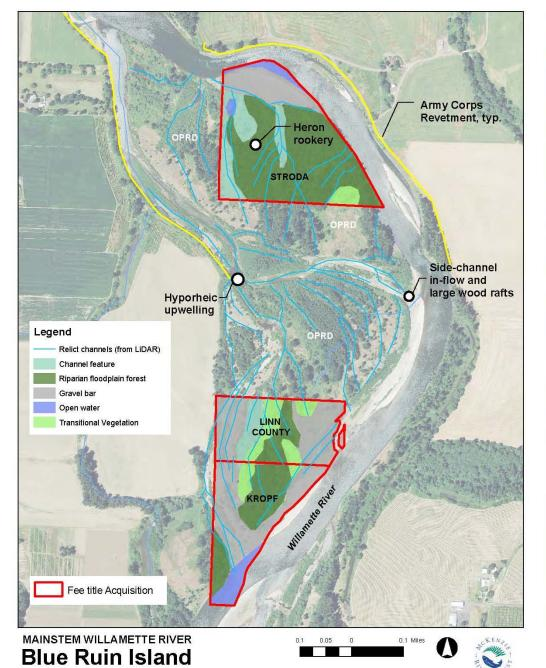
Current Status

- Established the Willamette Wildlife Mitigation Advisory Group with Tribes and regional stakeholders
- Developing project selection and prioritization criteria in a public process
- Coordinating with Willamette BiOp Habitat Technical Team
- Recommended 4 projects for 2011 funding
- Soliciting potential 2012 acquisition projects







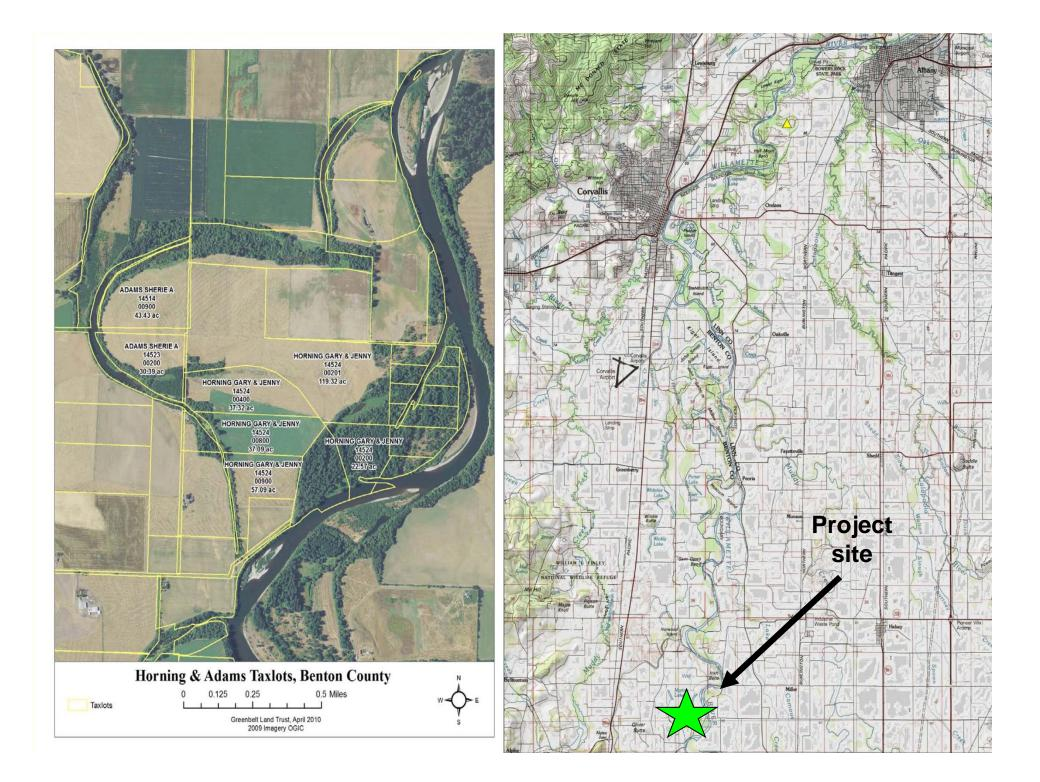


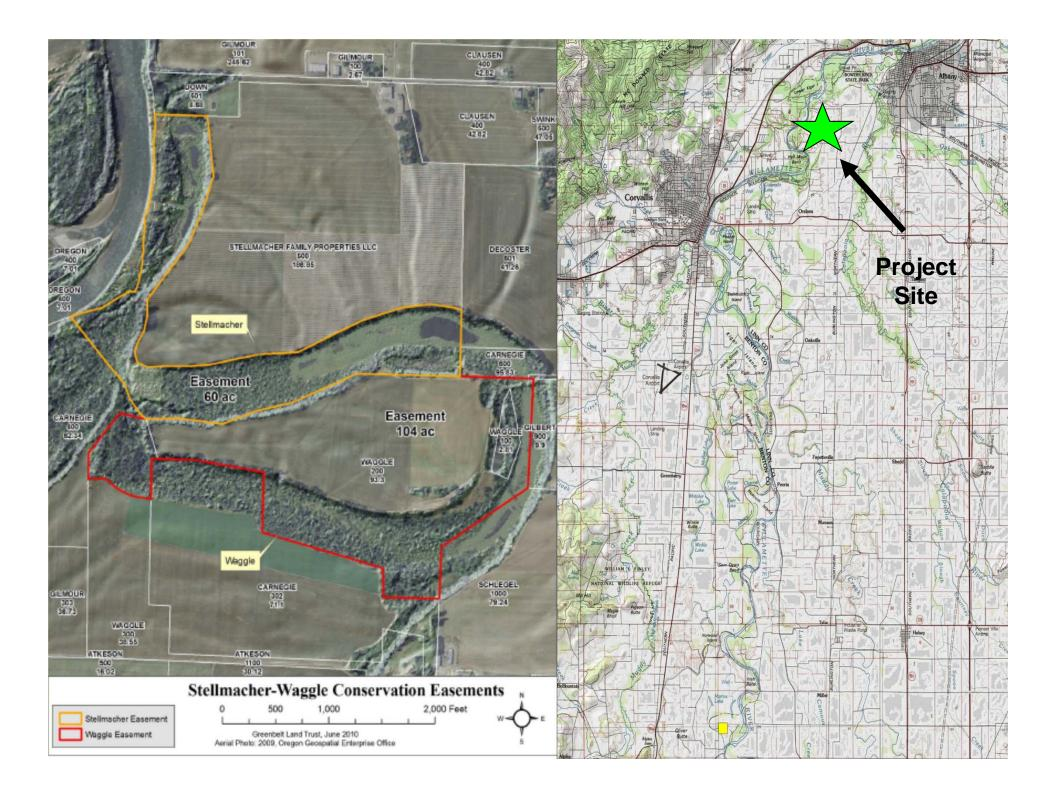



MAINSTEM WILLAMETTE RIVER Blue Ruin Island



Habitat Types & Features







Questions?

Laura Tesler 503-947-6086

Laura.Tesler@state.or.us